

NYSDOH STATEWIDE MOSQUITO-BORNE DISEASE ACTIVITY REPORT August 29, 2019

The New York State Department of Health (NYSDOH) collects, compiles, and analyzes information on mosquito-borne disease activity in New York State (NYS) and produces this weekly report during the mosquito season. Data in this report reflects testing performed by both NYSDOH's Wadsworth Center Laboratories (WC) and the New York City Department of Health and Mental Hygiene's (NYCDOHMH) Public Health Laboratory (PHL). Reports are generally issued on Wednesdays and reflect data reported through the previous Saturday.

Summary:

From August 22 through August 30:

- <u>West Nile Virus (WNV):</u>
 - 141 WNV-positive mosquito pools were identified. (Erie 2, Nassau 7, NYC 101, Onondaga 3, Rockland 10, Suffolk 18)
 - o 0 human cases of WNV infection were reported.
 - o 0 equine cases of WNV infection were reported.
 - 0 WNV presumptive viremic donors were reported to the Centers for Disease Control and Prevention (CDC).¹
- Eastern Equine Encephalitis Virus (EEEv):
 - 11 EEEv-positive mosquito pools were identified. (Madison 1, Onondaga 2, Oswego 8)
 - o 0 human cases of EEEv infection were reported.
 - 1 equine case of EEEv infection was reported. (Ontario 1)
- Zika Virus (ZIKV):
 - *Aedes albopictus* was not identified in any additional counties. *Aedes aegypti* was not identified anywhere in the State.
 - o 0 mosquito pools were positive for Zika virus.
 - 0 human cases were reported to NYSDOH. No cases of Local mosquito-borne transmission (LMBT) were identified.²
- Chikungunya Virus (CHIKV), Dengue Virus (DENV), and Malaria:³
 - $\circ~$ 0 human cases of CHIKV infection were reported to NYSDOH. No cases of LMBT were identified.
 - $\circ~$ 0 human cases of DENV infection were reported to NYSDOH. No cases of LMBT were identified.
 - $\circ~$ 0 human cases of Malaria infection were reported to NYSDOH. No cases of LMBT were identified.

Year to date:

- <u>WNV:</u>
 - o 361 WNV-positive mosquito pools have been identified.
 - o 0 human cases of WNV infection have been reported.
 - o 0 equine cases of WNV infection have been reported.
 - o 0 WNV presumptive viremic donors have been reported to CDC.

• EEEv:

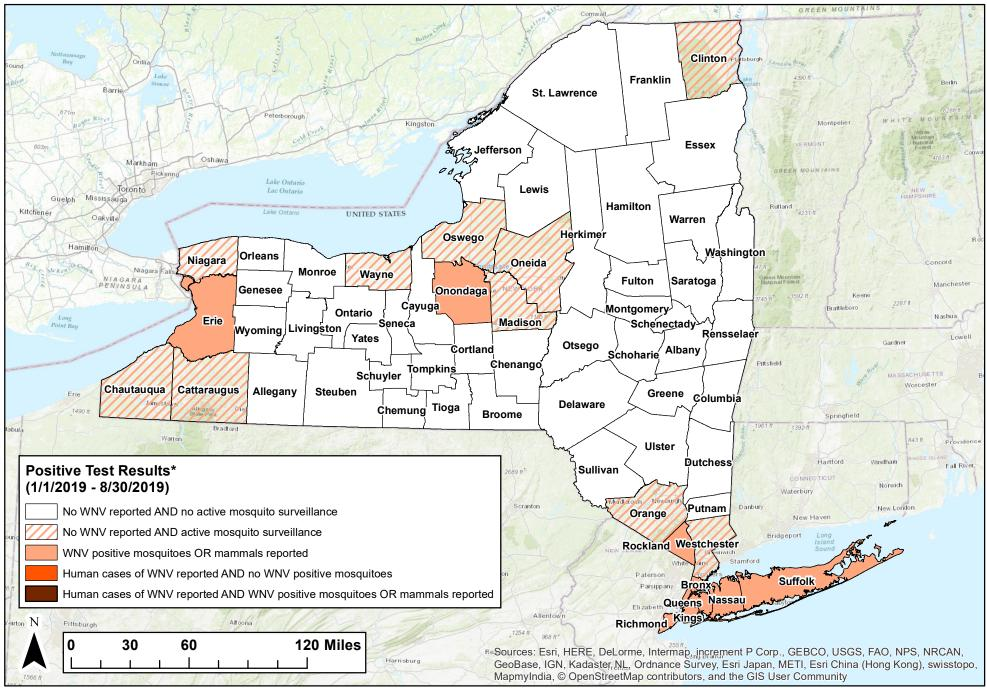
- 41 EEEv-positive mosquito pools have been identified.
- 0 human cases of EEEv infection have been reported.
- 3 equine cases of EEEv infection have been reported.
- <u>ZIKV</u>:
 - Aedes albopictus has been identified in 5 counties (Nassau, Orange, Rockland, Suffolk, Westchester) and in NYC. Aedes aegypti has not been identified anywhere in the state.
 - o 0 mosquito pools have been positive for Zika virus.
 - 3 human cases have been reported to NYSDOH. No cases of LMBT have been identified.
- CHKV, DENV, and Malaria:
 - 1 human case of CHIKV infection has been reported to NYSDOH. No cases of LMBT have been identified.
 - 10 human cases of DENV infection have been reported to NYSDOH. No cases of LMBT have been identified.
 - $\circ~$ 25 human cases of Malaria infection have been reported to NYSDOH. No cases of LMBT have been identified.

¹ Presumptive viremic donors (PVDs) are people who had no symptoms at the time of donating blood (people with symptoms are deferred from donating) through a blood collection agency, but whose blood tested positive in preliminary tests when screened for the presence of West Nile virus. Some PVDs do go on to develop symptoms after donation, at which point they would be included in the count of human disease cases by their state.

²Local mosquito-borne transmission is defined by the absence of the following epidemiological risk factors: recent travel to a country or region with known active ZIKV transmission OR sexual contact with a recent traveler from these areas; recent blood transfusion; recent laboratory exposure to ZIKV; or mother-to-child transmission during pregnancy. NYCDOHMH directly reports human cases of ZIKv infection to CDC.

³NYCDOHMH directly reports human cases of CHIKV, DENV and malaria infection to CDC.

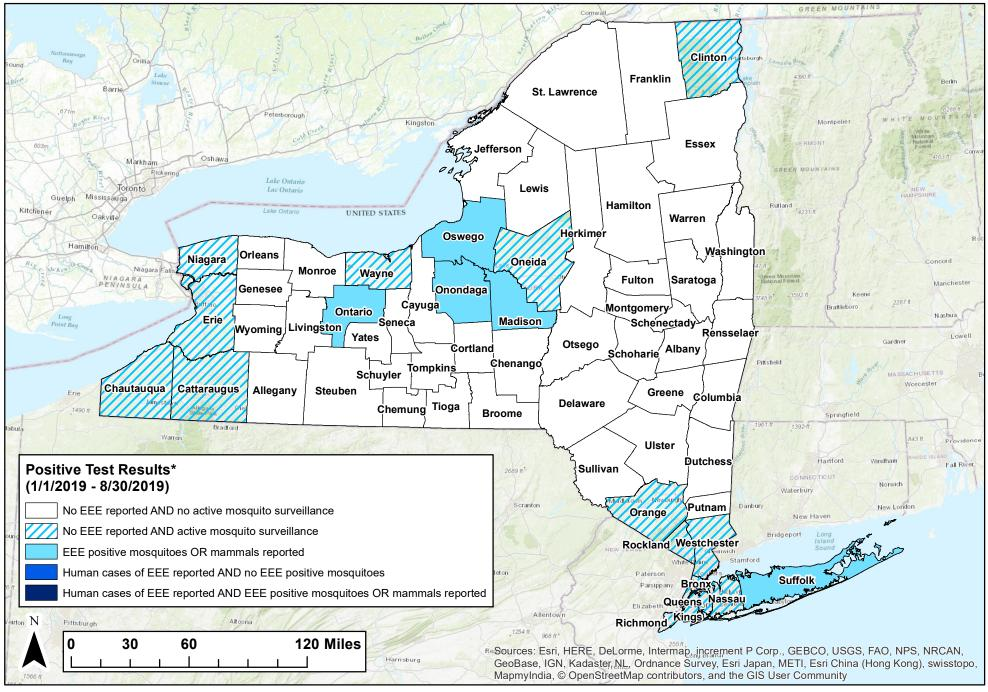
2019 West Nile Virus Surveillance Summary



*The number of WNV positive mosquitoes, mammal infections or human cases depends, in part, on the amount of surveillance and testing performed in each county, and is not necessarily associated with the degree of WNV risk.

-- Map shows results reported through date range indicated.

2019 Eastern Equine Encephalitis Virus Surveillance Summary

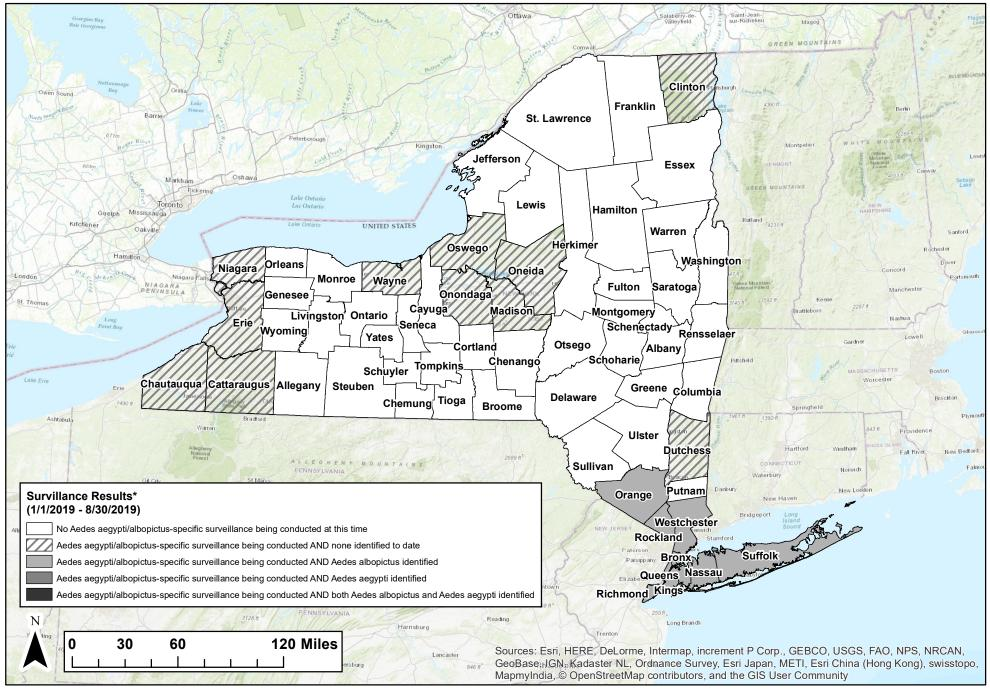


*The number of EEE positive mosquitoes, mammal infections or human cases depends, in part, on the amount of surveillance and testing performed in each county, and is not necessarily associated with the degree of EEE risk. -- Map shows results reported through date range indicated.

Map Scale: 1:3,000,000

NYSDOH, BCDC - August 30, 2019

2019 Aedes aegypti/albopictus Surveillance Summary

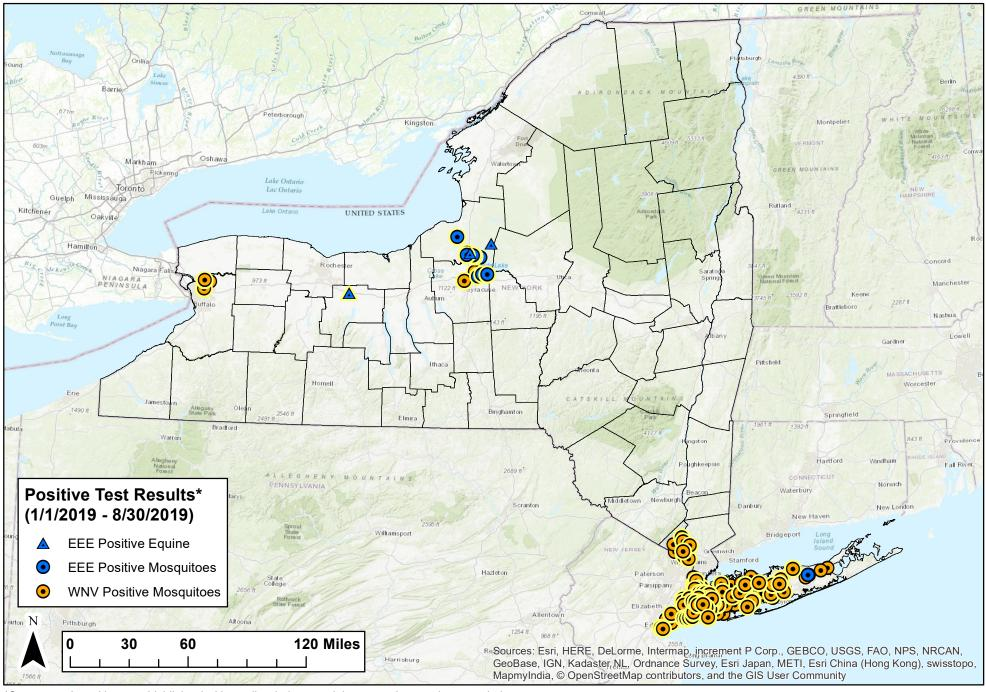


*The total number of Aedes aegypti or albopictus identified within a county depends on the amount of surveillance performed in each county, and is not necessarily associated with degree of Zika risk.

-- Map shows results reported through date range indicated.

Map Scale: 1:3,000,000 NYSDOH,

2019 Mosquito-borne Illness Surveillance



*Current week positives are highlighted with a yellow halo around the respective specimen symbols.

-- Human cases represent local mosquito-borne transmission (LMBT). Travel associated cases are not included.

-- NYC positive human cases are placed randomly in the patient's county of residence.

-- Map shows results reported through date range indicated.

Map Scale: 1:3,000,000

New York State Arboviral Surveillance Summary 1/1/19-8/30/19

Jurisdiction	Eas	stern Equine	Encephalitis	West Nile				
	Cases		Positive Mosquito Pools	Cases		Positive Mosquito Pools		
	Human	Equine	Positive Mosquito Pools	Human	Equine	Positive Mosquito Pools		
ALBANY	0	0		0	0			
ALLEGANY	0	0		0	0			
BROOME	0	0		0	0			
CATTARAUGUS*	0	0	0	0	0	0		
CAYUGA	0	0	-	0	0			
CHAUTAUQUA*	0	0	0	0	0	0		
CHEMUNG	0	0		0	0			
CHENANGO	0	0	i i	0	0			
CLINTON*	0	0	0	0	0	0		
COLUMBIA	0	0		0	0			
CORTLAND	0	0		0	0			
DELAWARE	0	0		0	0			
DUTCHESS	0	0	0	0	0	0		
ERIE*	0	0	0	0	0	3		
ESSEX	0	0		0	0			
FRANKLIN	0	0		0	0			
FULTON	0	0		0	0			
			<u> </u>	-	-			
GENESEE	0	0		0	0			
GREENE	0	0		0	0			
HAMILTON	0	0		0	0			
HERKIMER	0	0		0	0			
JEFFERSON	0	0	-	0	0			
LEWIS	0	0		0	0			
LIVINGSTON	0	0		0	0			
MADISON*	0	0	1	0	0	0		
MONROE	0	0		0	0			
MONTGOMERY	0	0		0	0			
NASSAU*	0	0	0	0	0	21		
NIAGARA*	0	0	0	0	0	0		
ONEIDA*	0	0	0	0	0	0		
ONONDAGA*	0	0	4	0	0	4		
ONTARIO	0	1	i i	0	0			
ORANGE*	0	0	0	0	0	0		
ORLEANS	0	0	i i	0	0			
OSWEGO*	0	2	30	0	0	0		
OTSEGO	0	0	-	0	0			
PUTNAM	0	0	0	0	0	0		
RENSSELAER	0	0		0	0			
ROCKLAND*	0	0	0	0	0	14		
ST LAWRENCE	0	0		0	0			
SARATOGA	0	0		0	0			
SCHENECTADY	0	0		0	0			
SCHOHARIE	0	0		0	0			
SCHUYLER				0	0			
	0	0			-			
SENECA	0	0		0	0			
STEUBEN	0	0		0	0			
SUFFOLK*	0	0	6	0	0	53		
SULLIVAN	0	0	0	0	0	0		
TIOGA	0	0		0	0			
TOMPKINS	0	0		0	0			
ULSTER	0	0	0	0	0	0		
WARREN	0	0		0	0			
WASHINGTON	0	0		0	0			
WAYNE*	0	0	0	0	0	0		
WESTCHESTER*	0	0	0	0	0	0		
WYOMING	0	0		0	0			
YATES	0	0		0	0			
NYS (excluding NYC) TOTAL	0	3	41	0	0	95		
NYC* TOTAL	0	0	0	0	0	266		
NYS TOTAL	0	3	41	0	0	361		

*Jurisdiction conducting mosquito surveillance. **Number(s) in parentheses indicates fatal case(s)

New York State Arboviral Surveillance Summary 1/1/19-8/30/19

	Zika						
Jurisdiction	Human		Positive Mosquito				
	Travel associated	LMBT**	Pools				
ALBANY	0	0					
ALLEGANY	0	0					
BROOME	0	0					
CATTARAUGUS*	0	0	0				
CAYUGA CHAUTAUQUA*	0	0					
	0	0	0				
CHEMUNG CHENANGO	0	0					
CLINTON*	0	0					
COLUMBIA	0	0					
CORTLAND	0	0					
DELAWARE	0	0					
DUTCHESS*	0	0					
ERIE*	0	0	0				
ESSEX	0	0					
FRANKLIN	0	0					
FULTON	0	0					
GENESEE	0	0					
GREENE	0	0					
HAMILTON	0	0					
HERKIMER	0	0					
JEFFERSON	0	0					
LEWIS	0	0					
LIVINGSTON	0	0					
MADISON*	0	0	0				
MONROE	0	0					
MONTGOMERY	0	0					
NASSAU*	2	0	0				
NIAGARA*	0	0	0				
ONEIDA*	0	0	0				
ONONDAGA*	0	0	0				
ONTARIO	0	0					
ORANGE*	0	0	0				
ORLEANS	0	0					
OSWEGO*	0	0	0				
OTSEGO	0	0					
PUTNAM*	0	0	0				
RENSSELAER	0	0					
ROCKLAND*	0	0	0				
ST LAWRENCE	0	0					
SARATOGA	0	0					
SCHENECTADY	0	0					
SCHOHARIE	0	0					
SCHUYLER	0	0					
SENECA	0	0					
STEUBEN	0	0					
SUFFOLK*	1	0	0				
SULLIVAN	0	0	0				
TIOGA	0	0	i				
TOMPKINS	0	0					
ULSTER	0	0	0				
WARREN	0	0					
WASHINGTON	0	0					
WAYNE*	0	0	0				
WESTCHESTER*	0	0	0				
WYOMING	0	0					
YATES	0	0					
NYS (excluding NYC) TOTAL	3	0	0				
NYC* ⁺ TOTAL							
NYS TOTAL	3	0	0				

* Jurisdiction conducting mosquito surveillance. **Local mosquito-borne transmission. [†]NYCDOHMH directly reports human cases of ZIKv infection to CDC.

New York State Arboviral Surveillance Summary 1/1/19-8/30/19

Jurisdiction		Chikungunya			Dengue			Malaria			
		n Cases	Positive Mosquito Pools	Humar	n Cases	Destition	Human Cases				
	Travel associated	LMBT**		Travel associated	LMBT**	Positive Mosquito Pools	Travel associated	LMBT**	Positive Mosquito Pools		
ALBANY	0	0		1	0		1	0			
ALLEGANY	0	0		0	0		0	0			
BROOME	0	0		0	0		0	0			
CATTARAUGUS*	0	0	0	0	0	0	0	0	0		
CAYUGA	0	0		0	0		0	0			
CHAUTAUQUA*	0	0	0	0	0	0	0	0	0		
CHEMUNG	0	0		0	0		0	0			
CHENANGO	0	0		0	0		0	0			
CLINTON*	0	0	0	0	0	0	0	0	0		
COLUMBIA	0	0		0	0		0	0			
CORTLAND	0	0		0	0		0	0			
DELAWARE	0	0	I I	0	0		0	0	I I		
DUTCHESS	0	0	0	0	0	0	3	0	0		
ERIE*	0	0	0	1	0	0	0	0	0		
ESSEX	0	0		0	0		0	0			
FRANKLIN	0	0	 	0	0		0	0	 		
FULTON					-			-			
GENESEE	0	0	 	0	0		0	0	 		
GREENE		-			-			-			
	0	0		0	0		0	0			
HAMILTON	0	0		0	0		0	0			
HERKIMER	0	0		0	0		0	0			
JEFFERSON	0	0		0	0		0	0			
LEWIS	0	0		0	0		0	0			
LIVINGSTON	0	0		0	0		0	0			
MADISON*	0	0	0	0	0	0	0	0	0		
MONROE	0	0		1	0		2	0			
MONTGOMERY	0	0		0	0		0	0			
NASSAU*	0	0	0	2	0	0	7	0	0		
NIAGARA*	0	0	0	0	0	0	0	0	0		
ONEIDA*	0	0	0	0	0	0	0	0	0		
ONONDAGA*	0	0	0	0	0	0	4	0	0		
ONTARIO	0	0		0	0		0	0			
ORANGE*	0	0	0	1	0	0	0	0	0		
ORLEANS	0	0		0	0		0	0			
OSWEGO*	0	0	0	1	0	0	0	0	0		
OTSEGO	0	0		1	0		0	0			
PUTNAM	0	0	0	0	0	0	0	0	0		
RENSSELAER	0	0		0	0		0	0			
ROCKLAND*	0	0	0	0	0	0	1	0	0		
ST LAWRENCE	0	0		0	0		0	0			
SARATOGA	0	0		0	0	i	0	0	i		
SCHENECTADY	0	0		0	0		0	0			
SCHOHARIE	0	0		0	0		0	0			
SCHUYLER	0	0		0	0		0	0			
SENECA	0	0		0	0		0	0			
STEUBEN	0	0		0	0		0	0			
SUFFOLK*	1	0	0	1	0	0	1	0	0		
SULLIVAN	0	0	0	0	0	0	1	0	0		
TIOGA	0	0		0	0		0	0			
TOMPKINS	0	0		0	0		0	0			
ULSTER	0	0	0	0	0	0	0	0	0		
WARREN	0	0		0	0		0	0			
WASHINGTON	0	0		0	0		0	0			
WASHINGTON WAYNE*	0	0	0	0	0	0	0	0	0		
WAYNE WESTCHESTER*	0	0	0	0	0	0	5	0	0		
WESTCHESTER" WYOMING				0					-		
	0	0		-	0		0	0			
YATES	0	0		0	0		0	0			
NYS (excluding NYC) TOTAL NYC* ⁺ TOTAL	1	0	0	10 	0	0	25 	0	0		
NYS TOTAL	1	0	0	10	0	0	25	0	0		

*Jurisdiction conducting mosquito surveillance. "Local mosquito-borne transmission. [†]NYCDOHMH directly reports human cases of CHKV, DENV and malaria infection to CDC.

United States Mosquito-Borne Disease Surveillance and Other Information

Current and historic nationwide surveillance information on mosquito-borne illnesses in the United States can be found at https://wwwn.cdc.gov/arbonet/Maps/ADB_Diseases_Map/index.html

- Specific information about WNV, including statistics and maps, can be found at <u>http://www.cdc.gov/westnile/</u>.
- Specific information about EEEv, including statistics and maps, can be found at <u>http://www.cdc.gov/EasternEquineEncephalitis</u>.
- Specific information about Zika virus, including statistics and maps of areas with active mosquito-borne transmission of Zika virus can be found at http://www.cdc.gov/zika/.
- Specific information about chikungunya virus, including statistics and maps, can be found at <u>http://www.cdc.gov/chikungunya/.</u>
- Specific information about dengue fever, including statistics and maps, can be found at can be at <u>http://www.cdc.gov/dengue/</u>.
- Specific information about malaria, including statistics and maps, can be found here at <u>http://www.cdc.gov/malaria/</u>.